
"Woolly Bully"- Hemlock Trees and the Invasive Pest, the Woolly Adelgid





Tips for Successful Field Experiences

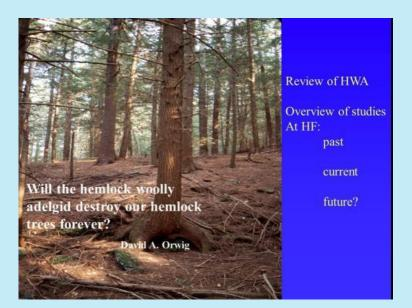
- Send a letter home explaining your study and include tentative dates for field work
- Prepare your field site- check for any hazards.
- Make sure all students visit the restroom before leaving
- Practice data taking and other skills inside first
- Check all supplies before going out.
- All students should be responsible for completing a data sheet.
- Remind students that going outside for science is a privilege. Review the basic rules each time.
- Have your active students carry the heavy equipment!

Safety First +

- √ All students should have appropriate footwear and clothing.
- √ Check with students or the school nurse for possible allergies.
- $\sqrt{}$ If it is sunny, hats and sunscreen should be worn.
- √ Thoroughly check your field site for hazards such as bees' nests and hanging branches.
- √ A little rain is ok, but stay out of the woods during storms and on very windy days.
- $\sqrt{}$ Take a radio or cell phone with you.
- √ Review safety rules often.



Get Started in the Classroom-





Show Some Pictures-Pictures of students participating in the study are helpful.

Show Dave's PowerPoint.



Department of Agriculture Forest Service Northeastern Area tate and Private Forestry NA-PP-09-05

Hemlock Woolly Adelgid

Native to Axia, the hemiock woolly adelgid (Adelges trages) is a small, sphalidise moset that theretens the health and sustainability of eastern hemiock (Trage canadeuts) and Carolia hemiock (Trage carobinson) in the Eastern. In the Eastern Line of States from Maine to Georgia, where infestionation covered shout half of the range of hemiock. Areas of extensive tree mortality and decline are from throughout the impact has been most severe in some steas of Virginia, New Jersey, Fennany's vanish and Connectiont.

Hemlock decline and mortality typically occur within a to 10 years of infestation in the messer, northern range, but can occur as a limit as 3 to 6 years in six southern range. Other hemlock tressors, including drought, poor site conditions, and muset and disease perts such as elegange hemlock occur (Portrosi activator), hemlock looped (Lamedonia Streithern furcillario), spurce spuder unit of the control of

Hosts

The hemlock woolly adelgid develops and reproduces




Frame 1.—Hamlock woolly adelpid ovisi

observed from late fall to early summer on the underside of the outermost branch tips of hemlock trees (figure 1).

Life History

The hemlock woodly adelgid is parthenogenetic (all individuals are female with asexual reproduction) and has ust trages of development the egg, four symphial instars, and the shift. The adelgid completes two generations a year from early summer to underpring of the following year: (June-Match). The spring penetation, the progredient, development of the development of the contract of the development of the dev

Do some research - there's a lot on line too.





Practice measuring new growth in the classroom first- this is key!

Preview the data sheet in the classroom. Have the students fill in the top portion. Remind them how important it is to include the date!

Where is the crown of the tree?



Harvard Forest Schoolyard Ecology Woolly Bully: Hemlock Trees and the Invasive Pest, the Woolly Adelgid

Student Data Sheet

Name(s):			
School:			
Date:			
Tree ID Nu	<u>ımber:</u>		
Tree Crow	n health (0-3):		
0	- Healthy-all green	4 - dead-killed by HWA	
1	 Some bare branches 	5 - cut down due to HWA	
2	-Unhealthy- half or more bare branches	6 – cut down for other reasons	
3	-Dead- no green needles		

Time of measure	: Autumn	Spring	Spring
ID	New Growth	White wool	Number of
Tree/Branch	at Branch Tip (cm)	Present (1)	Egg Sacs
Number/letter		Absent (0)	On outermost 10cm
Tree Average	Average New	White wool	Average Number
Tree Number	Growth (cm)	Present (1)	of Egg Sacs
		Absent (0)	

ne >	
arvard Forest > Schoolyard LTER Databa	ise .
Schoolyard LTER Data	abase
ownload Data	
lelcome to the Harvard Forest Soress Submit.	choolyard LTER Database. To view and download data, select a project and
Project *	○ Fall Phenology
	OSpring Phenology
	OSpring Phenology OHemlock Woolly Adelgid
	OHemlock Woolly Adelgid
	OHemlock Woolly Adelgid OVernal Pools

You can access all your past data and other schools' too.

My method-

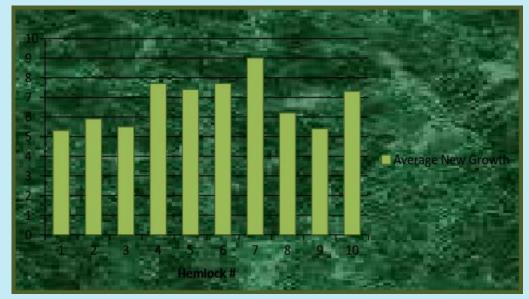
- I have six hemlock study trees. 1-6
- Each tree has ten branches marked A-J
- My students work in teams of four on one tree.
- They divide the branches up.
- Each student must complete a data sheet.
- They sit with their group in the classroom and we enter the data together on the IWB.







Average New Growth hemlock# cm 5.3 1 5.9 2 5.5 3 7.7 7.4 7.7 6 9 7 8 6.2 9 5.4 10 7.3 6.74 average




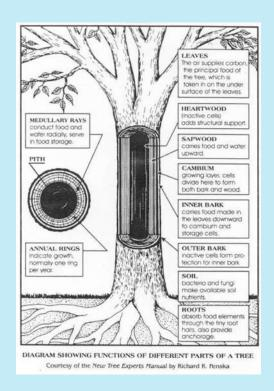
Assessment

Name		Date					
HWA Data Collection Assessment Rubric							
Heading – group names (yours first), school, tree	3 Detailed, accurate, neat, and complete!	2 Legible; most information included Some detail	1 Difficult to read; Incomplete, No detail				
id, date							
Field Notes							
Data • tree crown health • presence/ absence of HWA • new growth measurements							
Total points 9		My score					
Teacher Comments							

Name		Group #	Date				
Field Work Assessment Rubric							
	Always 3	Sometimes 2	Needs Improvement 1	Points			
I showed respect for all living things in and around the area of fieldwork							
I stayed with my group at all times, displayed good teamwork, and settled disagreements peacefully							
I completed my assignment and my data sheet is neat, complete, and accurate							
I used materials and the field site safely and responsibly.							
			Total Poin	ts			
Student Comments							
Teacher Comments							









Integrate lots of science- basic plant physiology, processes and forest ecology in general

Plot Studies With Students

Under the Hemlocks
Under the Hardwoods








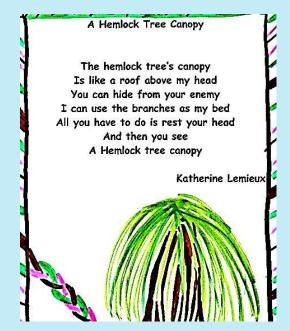
Group na Hemlock	mes Plot ~ plants	(small plants, grasses, moss, ferns)	Hemlock F	Plot ~ shrubs	Date(with woody stems
How Many?	Name of plant	Description	How Many?	Name of shrub	Description
	moss	0 none 3 50-75% 1 1-25% 4 75-100% 2 25-50%			
		# of Species			f Species
How Many?	Name of fungus	mushrooms and other fungi) Description	How Many?	Name	ngs and Saplin Description
Total #		# of Species	Total #	# 0	f Species_

Extending your study across the disciplines













Invasive Species Research











NATIONAL INVASIVE SPECIES INFORMATION CENTER











Home

About NISIC

News and Events

Council

Help

C SHARE

I Want To ...

Species?

Species

Find Images

Your

Feedback

Contact Us

Search NISIC

Go

- Search all USDA
- Advanced Search
- Search Tips

Browse by Geography

- United States
- International

Browse by Subject

- Aquatic Species
- P Plants
- P Animals
- Microbes
- P Economic Impacts
- Laws and Regulations
- Manager's Tool Kit
- ▶ Resource Library

You are here: Home

National Invasive Species Information Center (NISIC): Gateway to invasive species information; covering Federal, State, local, and international sources.

Invasive species are plants, animals, or pathogens that are non-native (or alien) to the ecosystem under consideration and whose introduction causes or is likely to cause harm. (See What is an Invasive Species for more information)

What's New on NISIC's Site:

- · See What's New (recent five items rotating below)
- Subscribe to NISIC What's New



National Invasive Species Awareness Week (NISAW) — Feb 22-28, 2015

Current Invasive Species News (from various sources):

- Read Invasive Species News
- Subscribe to Invasive Species News





Help to Control Invasive

f 💆 🖂 ...

See What's in My State

 Find Out What I Can Do What is an Invasive

Agricultural Research Service's Research on Invasive Species





Spotlights



Identify unknown species that may be invasive.



Calendar Invasive Species related Conferences



What You Can Learn how to prevent or



Education Invasive Species Resources for





Log In Create Watch Upload





The Infestation

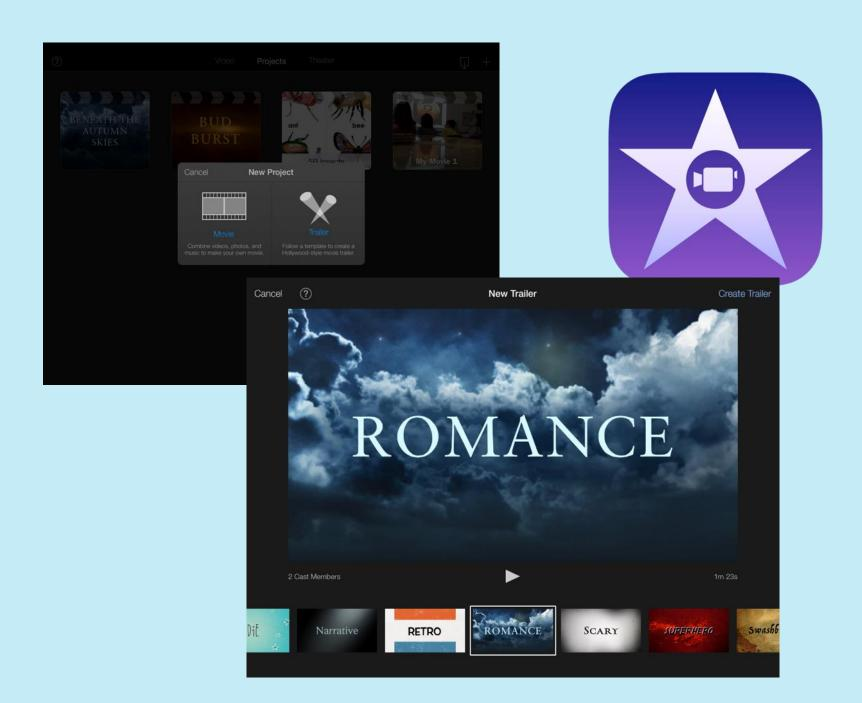
from kbennett 1 month ago / via iOS 7 NOT YET RATED



Α	В	С	D	E	F	G
hemlock	1	2	3	4	5	average
plants	0	0	0	1	0	0.2
fungus	2	1	0	1	2	1.2
insects	3	1	3	2	1	2
soil temperat	11	12	10	10	12	11
hardwoods	1	2	3	4	5	
plants	20	25	35	37	20	27.4
fungus	1	3	2	1	2	1.8
insects	3	2	1	3	1	2
soil temperat	11	11	12	13	16	12.6
	hemlock plants fungus insects soil temperat hardwoods plants fungus insects	hemlock 1 plants 0 fungus 2 insects 3 soil temperal 11 hardwoods 1 plants 20 fungus 1 insects 3	hemlock 1 2 plants 0 0 fungus 2 1 insects 3 1 soil temperal 11 12 hardwoods 1 2 plants 20 25 fungus 1 3 insects 3 2	hemlock 1 2 3 plants 0 0 0 fungus 2 1 0 insects 3 1 3 soil temperal 11 12 10 hardwoods 1 2 3 plants 20 25 35 fungus 1 3 2 insects 3 2 1	hemlock 1 2 3 4 plants 0 0 0 1 fungus 2 1 0 1 insects 3 1 3 2 soil temperal 11 12 10 10 hardwoods 1 2 3 4 plants 20 25 35 37 fungus 1 3 2 1 insects 3 2 1 3	hemlock 1 2 3 4 5 plants 0 0 0 1 0 fungus 2 1 0 1 2 insects 3 1 3 2 1 soil temperat 11 12 10 10 12 hardwoods 1 2 3 4 5 plants 20 25 35 37 20 fungus 1 3 2 1 2 insects 3 2 1 3 1







+Katherine Search Images Maps Play YouTube News Gmail More -Google hemlock woolly adelgid Maps

News

Shopping

About 94,900 results

Images

Any time Past hour Past 24 hours Past week Past month

Past year

All results

Verbatim

Scholarly articles for hemlock woolly adelgid

Videos

Hemlock wooly adelgid - McClure - Cited by 146

... response to the introduced hemlock woolly adelgid in ... - Orwig - Cited by 357 Biology and control of hemlock wooly adelgid - McCLURE - Cited by 147

Hemlock Woolly Adelgid - USDA Forest Service

www.na.fs.fed.us/fhp/hwa/ -

The hemlock woolly adelgid (HWA) Adelges tsugae was first described in western North America in 1924 and first reported in the eastern United States in 1951 ...

Pest Alert - Hemlock Woolly Adelgid - USDA Forest Service

na.fs.fed.us/spfo/pubs/pest_al/hemlock/hwa05.htm >

Hemlock Woolly Adelgid. Native to Asia, the hemlock woolly adelgid (Adelges tsugae) is a small, aphidlike insect that threatens the health and sustainability of ...

Images for hemlock woolly adelgid









Books

Hemlock woolly adelgid - Wikipedia, the free encyclopedia

en.wikipedia.org/wiki/Hemlock woolly adelgid -

Hemlock woolly adelgid (Adelges tsugae), or HWA, is member of the Sternorrhyncha suborder of the Order Hemiptera and native to East Asia. It feeds by ...

Characteristics - Control methods - Significance - References

Invasive Species: Animals - Hemlock Woolly Adelgid (Adelges tsugae)

www.invasivespeciesinfo.gov/animals/hwa.shtml -

A species profile for Hemlock Woolly Adelgid from USDA's National Invasive Species Information Center.

Hemlock Woolly Adelgid | UMass Amherst Landscape, Nursery ... extension.umass.edu/landscape/fact-sheets/hemlock-woolly-adelgid - About 45,800 results



en wikinedia.org Hemlock woolly adelgid 3072 × 2048 - 1316k - jpg



Image1.jpg 344 × 223 - 41k - jpg



The hemlock woolly adelgid 1984 × 1323 - 474k - jpg



ca.uky.edu of the hemlocks have died 384 × 288 - 27k - jpg



extension.umass.edu Maturing hemlock woolly 300 × 213 - 15k - jpg



na.fs.fed.us [Photo]:Hemlock woolly adelgid 243 × 166 - 17k - jpg



dec.ny.gov Hemlock Woolly Adelgid 800 × 533 - 109k - ipg



na fs fed us hemlock woolly adelgid. 507 × 348 - 66k - jpg



extension.umass.edu A mass of hemlock woolly 300 × 213 - 21k - jpg



Hemlock Woolly Adelgid 744 × 220 - 75k - jpg



Hemlock woolly adelgid nymphs Hemlock woolly adelgid on 343 × 231 - 137k - jpg



www2.ca.uky.edu 389 × 258 - 20k - jpg



Hemlock woolly adelgid



cedarlawn com Canadian hemlock is an



Hemlock Woolly Adelgid 411 × 268 - 50k - ipa



ukv.edu base of the hemlock needle

Northeastern Area

Forest Health Protection-Hemlock Woolly Adelgid

- Reports and







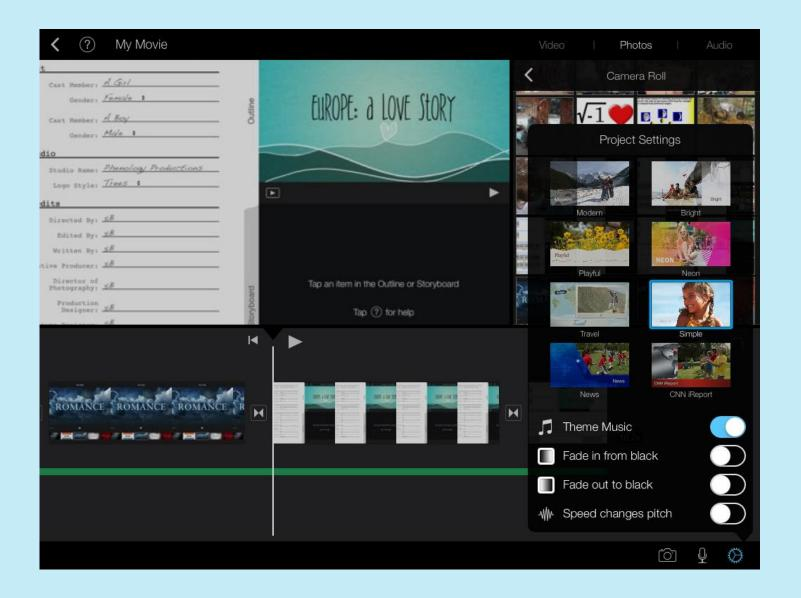
- The hemiock woolly adelgid (HWA) Adelges Isugae was first described in western North America in 1924 and first reported in the eastern United States in 1951 near Richmond, VA.
- search scientists using molecular genetics have recently determined that several distinct populations of HWA occur in Asia and western North America and we now know that HWA populations found in the East originated from southern Japan. In their salive range, these populations of HWA cause little demage to the hemiock trees they feed on as natural enemies and possible recensistance has evolved with this insect pest.
- n the absence of these natural control elements in eastern North America, this introduced insect pest attacks both eastern Canadian) and Carolina hamilock which are often damaged and killed within a few years of becoming infested. HWA is now stabilished from northeastern Georgia to southeastern Maine and as far west as eastern Kemucky and Tennesses.

Hot Topics

- HWA Predator Release and Monitoring Databas
- Implementation and Status of Biological Control of the Hemlock Woolly Adelgid-2011 . Fifth Symposium on Hemiock Woolly Adelpid in the Eastern United States - Asheville, NC, August 17-19, 2010
- · Pest Alert: Tip Blight on Eastern Hemlocks
- Standardizing Sampling for Detection and Monitoring of Hemlock Woolly Adeigid in Eastern Hemlock Forests—Scott Costa and Bradley Onken, PHTET-2006-16, October 2006
 - . HWA Bibliography Database HWA Initiative Strategic Plan 2014-2018
 - . HWA Communication Plan

- - Quarantines
 - State and Federal Reports
 - Hemiock Woolly Adelgid Home

Accessibility | Disclaimers | FOIA | Privacy Palicy | Information Quality | Print





And preloaded storyboard... Preview mess The Quest the camera roll

kbennett

Joined 2 years ago



Settings

Update your settings to change what appears here.



10x more storage space, unlimited HD videos, and full player customization



Recently Uploaded



The Crayfish Olympics 1 week ago



HWA trailer 5 months ago





The Infestation 1 month ago



Beneath the Autumn Skies 7 months ago

Recent Activity

Using Google Earth to Survey the Hemlocks in your Town



Step 1 Students print out maps (black and white are fine) of their house and yard from the computer. *Make sure they have the latitude and longitude in decimals (under tools).

Using Google Earth to Survey the Hemlocks in your Town



Step 2 Students take this map home. With a parent they color in any areas that have hemlock trees with a green crayon.

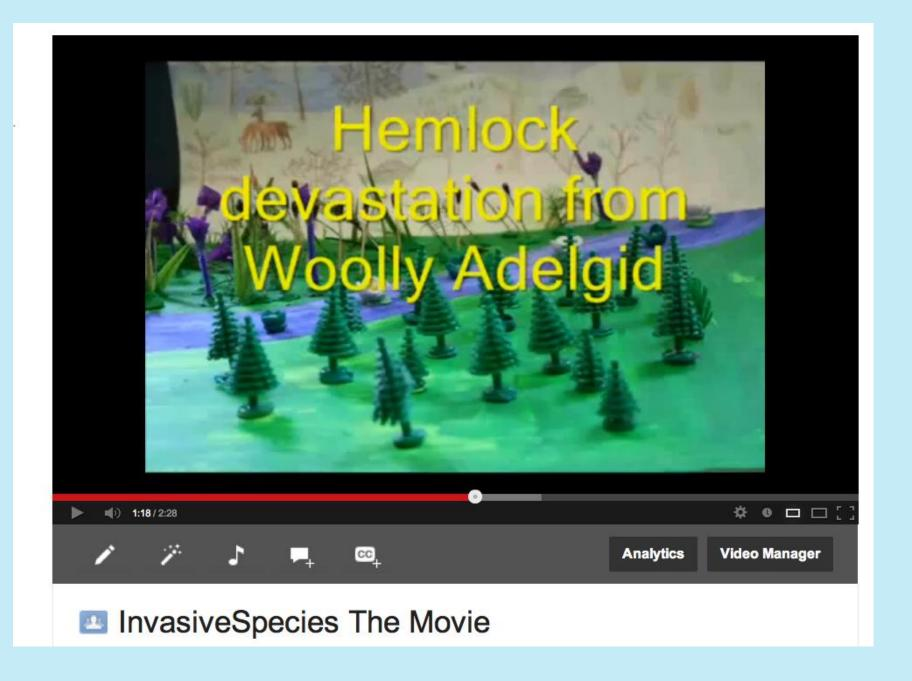
Using Google Earth to Survey the Hemlocks in your Town



Step 3 Students check each hemlock carefully for adelgid. If they see adelgid on a tree, mark that tree with an x on their map. Then take a sample, a small piece of the infested branch and seal it in a ziplock bag. Have the students bring it in to school to do a positive identification under the microscope.

2012 Ash HWA survey					
Name	address	latitude	longitude	Hemlocks	HWA + -
Josslyn Bourque	40 Winding Cove Rd	42 40 23.20	71 58 18 53	no	-
Ean Roy	22 Liberty Ln	42 37 45.36	71 54 16.52	yes	-
Connor Fagan	43 Juniper Rd	42 37 41.73	71 55 32.58	yes	-
Nicole Snow	56 Lincoln Ave	42 38 57.66	71 57 04.42	no	-
Michelle Lim	28 Main St.	42 38 10.06	71 54 27.77	no	-
Kahlan Jones	7 Cross St.	42 36 41.40	71 56 15.63	no	-
Megan Brown	14 Holden St.	42 38 27.56	71 54 25.40	no	-
Henry Rittberg	13 South School St.	42 36 33.18	71 55 56.84	yes	-
Tyler Money	50 Gardner Rd.	42 36 23.33	71 56 53.04	no	-
David Rousso	228 East Rindge Rd.	42 41 49.85	71 57 14.10	yes	-
Mackenzie Nims	402 Ashby Rd.	42 40 51.40	71 53 02 49w	no	-
Gabby Thomas	24 Juniper Rd.	42 37 47.65	71 55 40 38	yes	-
Mike Sullivan	70 Cushing St.	42 38 35.83	71 54 58 33" W	no	-
Rachael Law	58 Corey Hill Rd.	42 37 49.25	71 55 30 61	yes	-
Chloe Jess	222 Chesnut St.	42 34 27.08	71 59 05 52	yes	-
Ethan Hindle	46 Central St.	42 37 52.14	71 54 38 96 W	no	-
Liv Kuehl	51 Young Rd.	42 41 08.93	71 57 34 19 W	yes	-
Tyler Antley	53 Winchendon Rd	42 38 11.83	71 55 32. 91 W	yes	-
Jacob Fowler	15 South High St.	42 36 28.14	71 56 35 23 W	no	-
Jake Packard	3 Kelton Rd.	42 38 20.54	71 53 51 25W	yes	-
Finn Picone	49 Willard Rd.	42 37 40.20	71 54 35.38	yes	-
Olivia scarborough	32 south high st.	42 36 24.29	71 56 43 32	yes	-
Jenna Oulette	4 Mattakesett Cir	42 39 50.33	71 54 02.28	yes	-
Ben Gauthier	5 Winding Cove Rd.	42 40 19.98	71 58 10.38	yes	-

Step 4 Students enter the latitude and longitude of their house from their map on to a spreadsheet. I like to use Google Docs so we can all do it together in the computer lab. Now you have a record of the hemlock trees and adelgid in town. You can add to the spreadsheet every year.





BUD BURST