# Reading and Conserving the Vineyard

trustees



















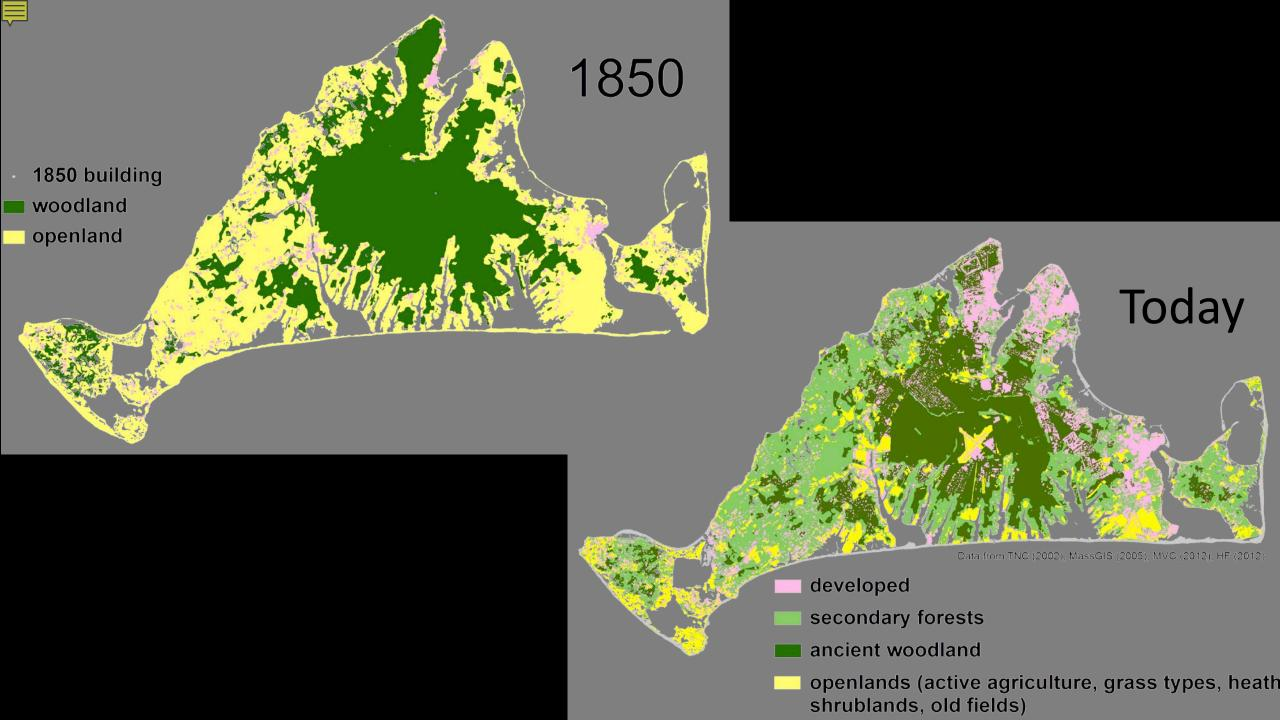


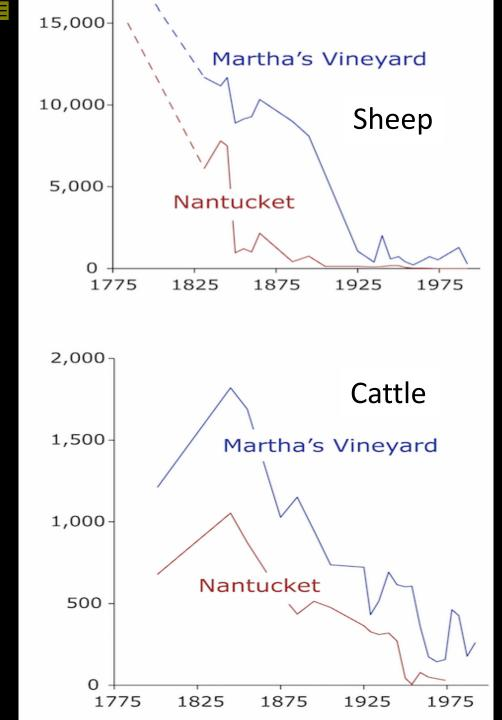



# THE LAND AND WATERS OF MARTHA'S VINEYARD

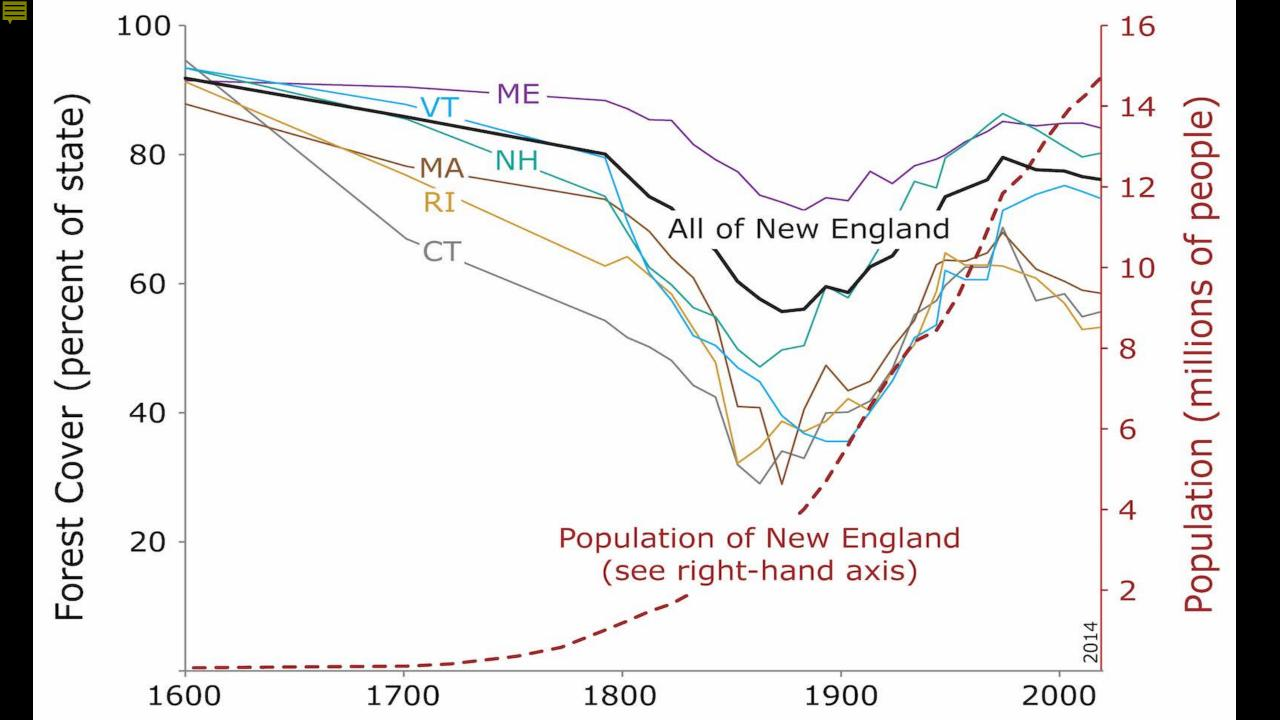
1850





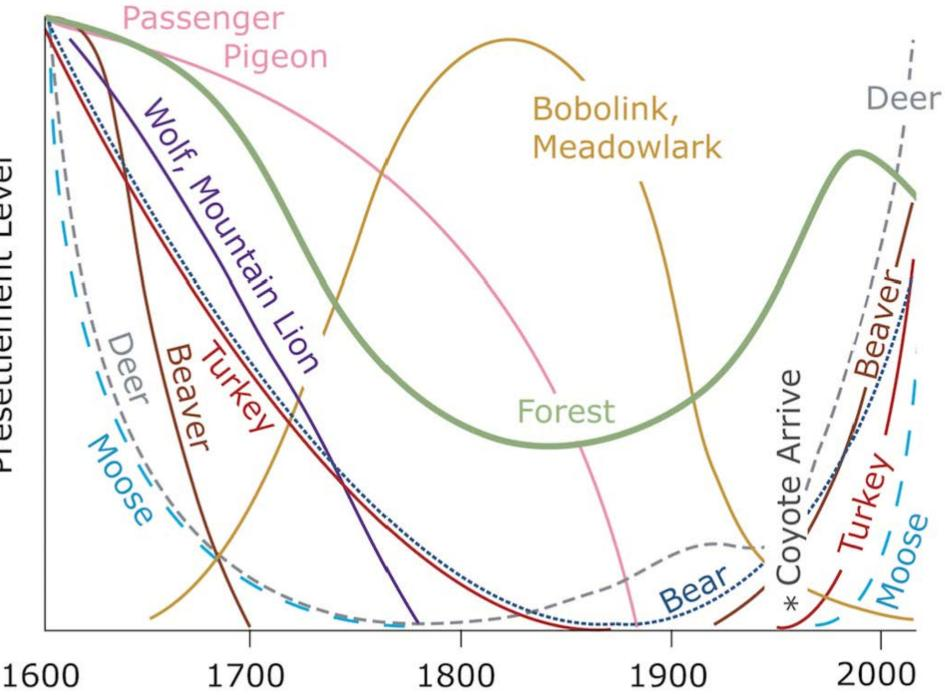




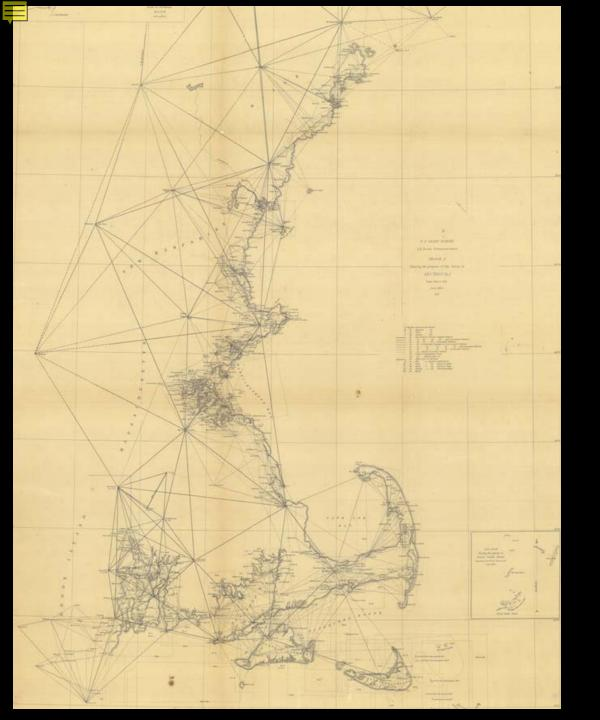





# Abundance Relative to Presettlement Level



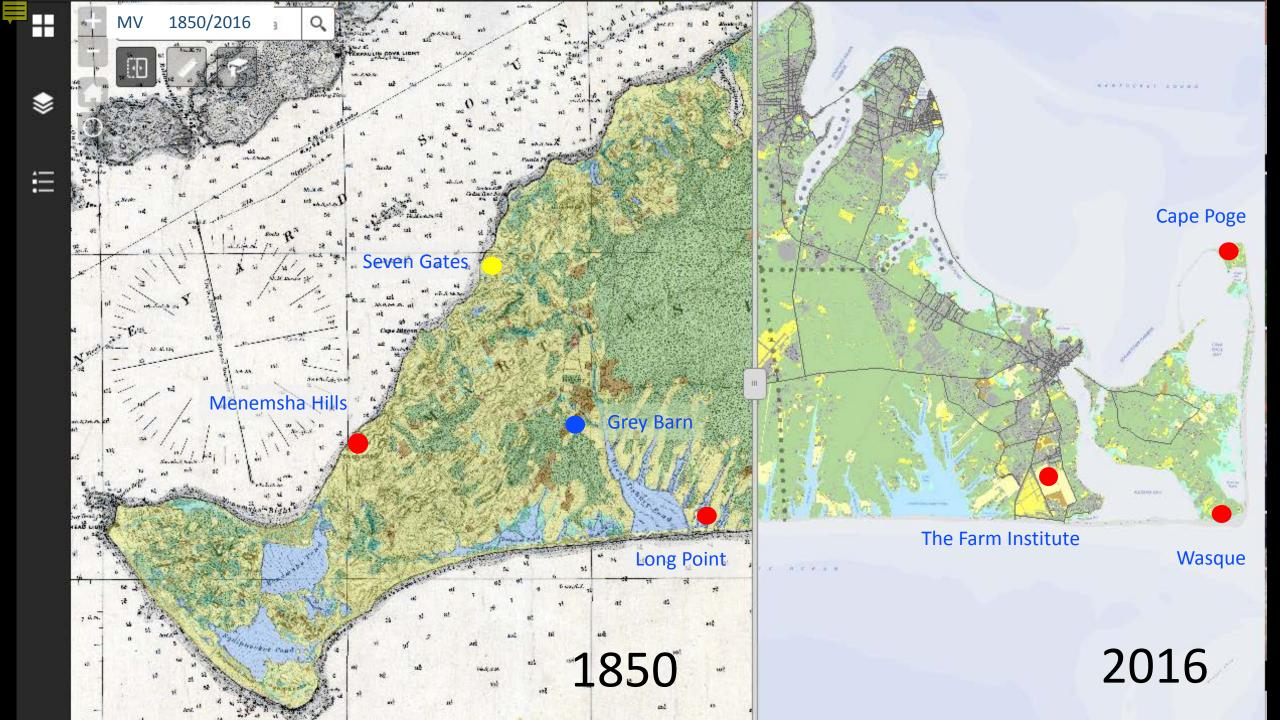
# History's Insights into Martha's Vineyard Today and Tomorrow The 1850 Map by Henry Laurens Whiting





"Henry Whiting could make a better map of the far side of a hill without seeing it than others could while standing before it." – Science Magazine 1897

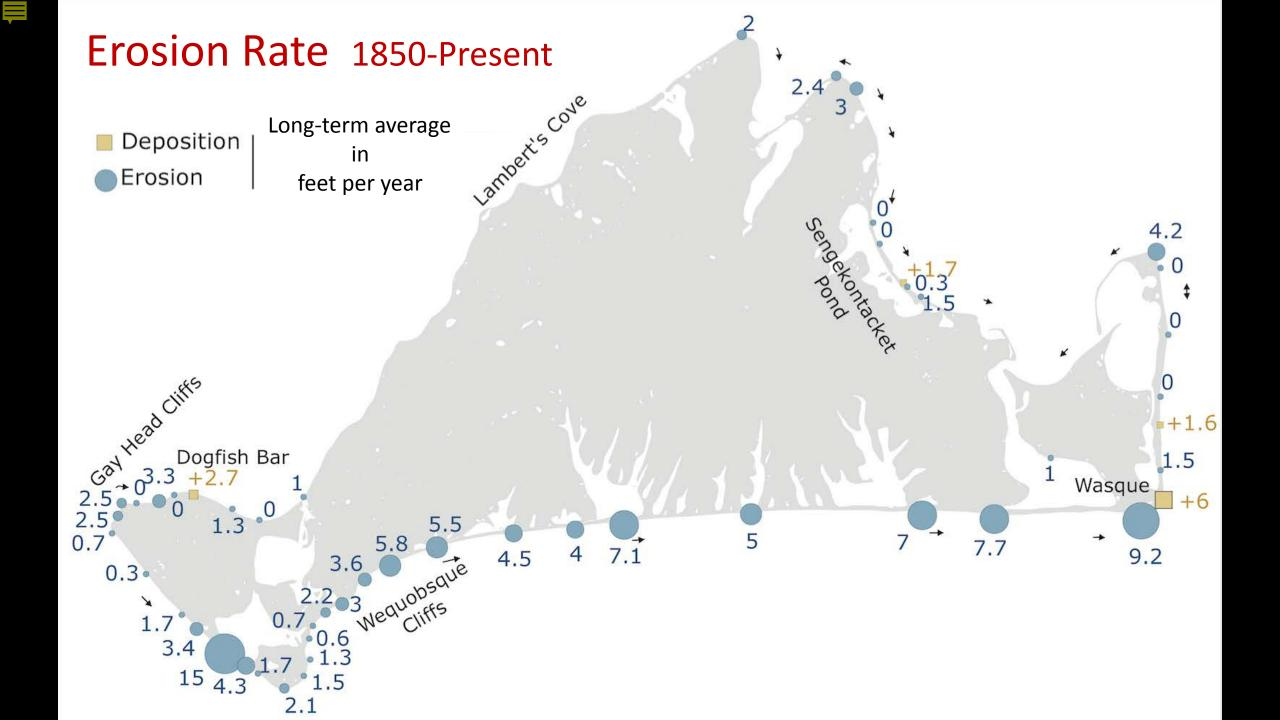


















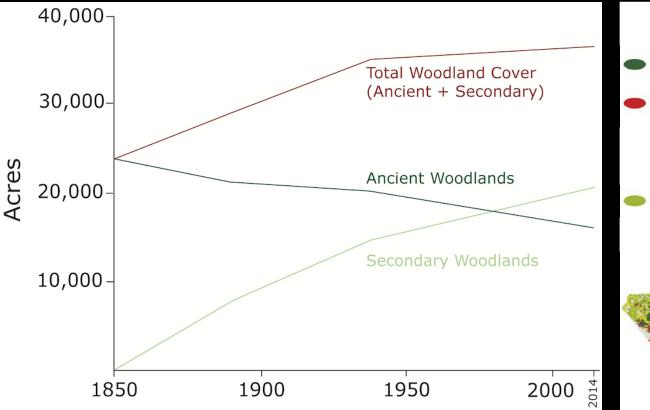
Woodlands from a Historical Perspective

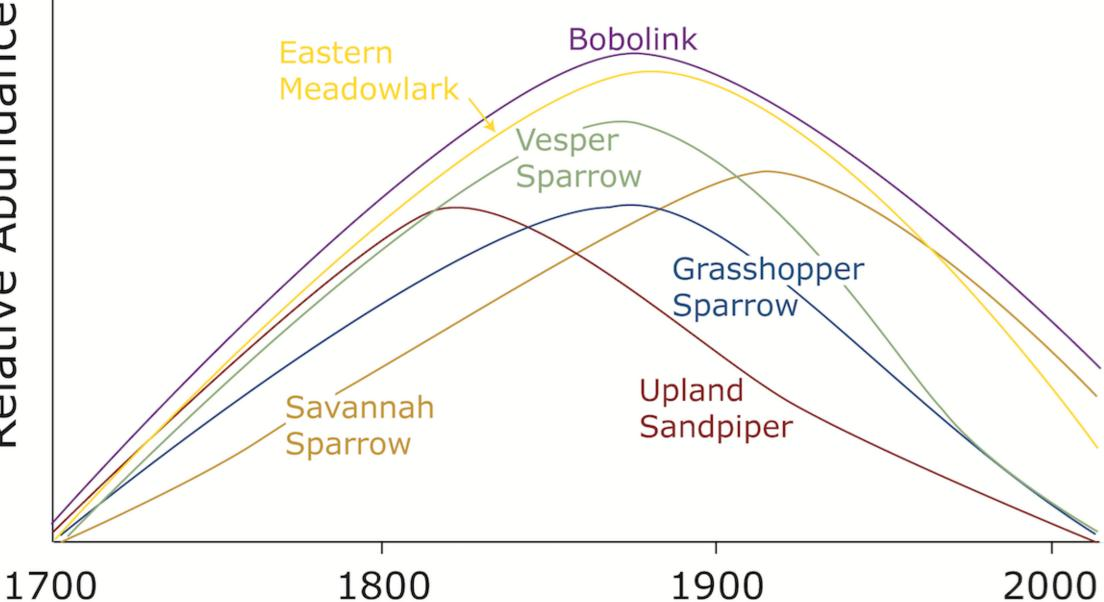
Ancient Woodland

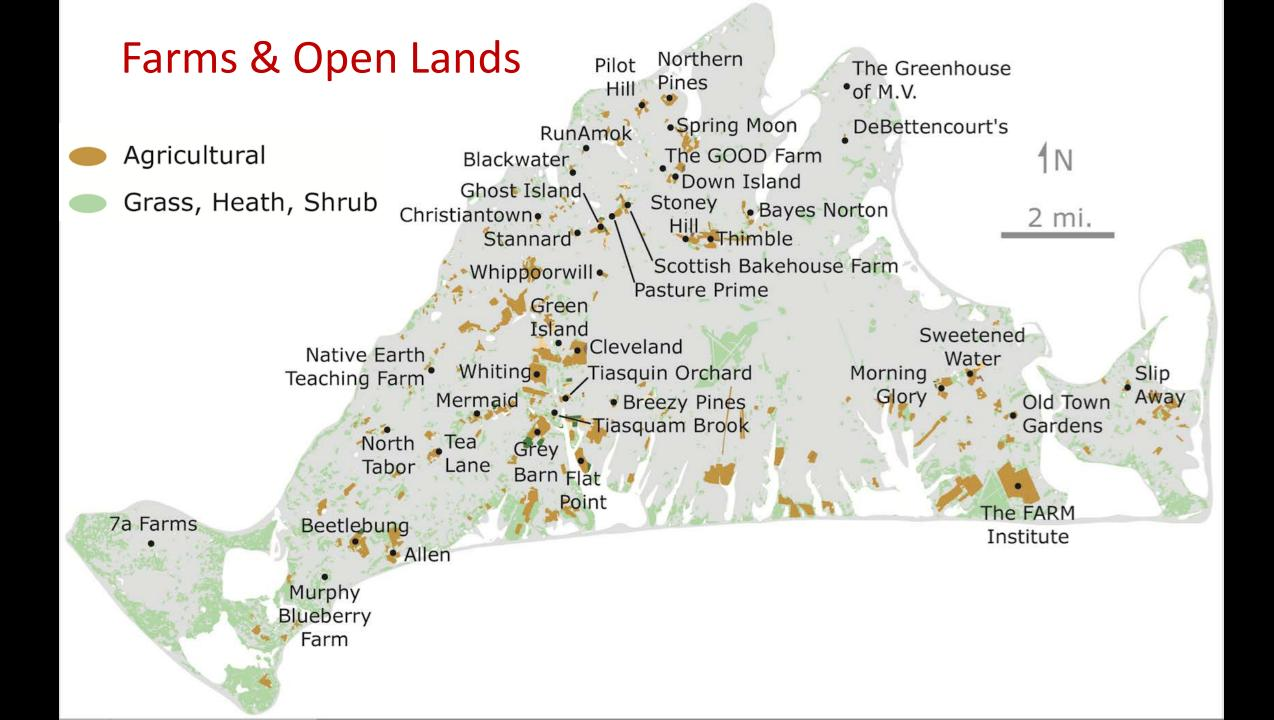
Ancient Woodland

Secondary Forest

Developed







### Ę

### A New Opportunity for Agriculture in Conservation

Farm Land -- Managed by Farmers

Conservation Land -- Managed by Conservationists







Martha's Vineyard Land Bank. From Mowing Machines to Renters and now Owners.... of Goats







### Vineyard Food Self-Sufficiency

Farms produce 4-7% of the food demand of the year-round population...

It could be 47% with...all existing farms and fields and 20% undeveloped prime ag soils...



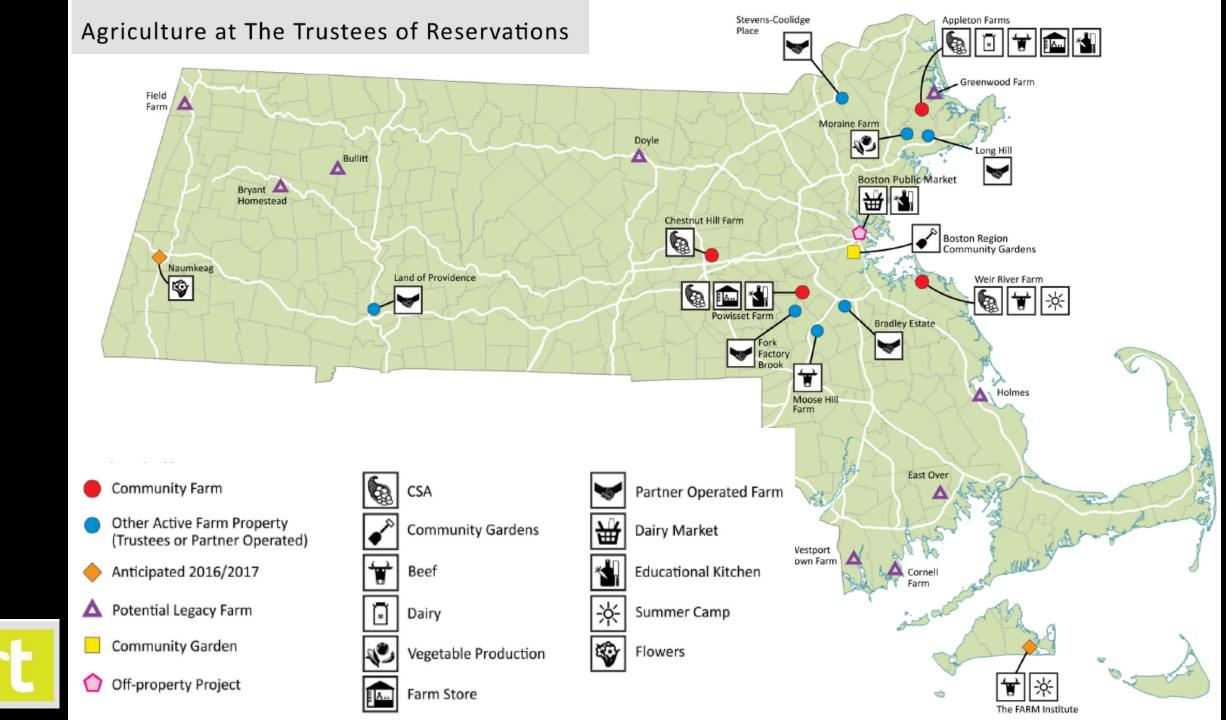


Agricultural Self Sufficiency on Martha's Vineyard

> 2010 Jo-Ann Taylor, MVC, Mark London, MVC

### Land Base for Agriculture

Existing Farm Land	1687 acres
Open Fields (not farmed)	693 acres



trustees







## -----

The Trustees of Reservations

# Sand Barrens Habitat Management





The Trustees

of Reservations

Land-use History & Restoration Ecology of Rare Sandplain Habitats

Land-Use History of Cape Poge & Wasque

The Trustees

of Reservations

